





#### International Hydrographic Organization

#### - S-100 – New Geospatial Standard for Marine Data and Information

Robert WARD

Director, IHB

robert.ward@ihb.mc





### S-57 - International Transfer Standard

- IHO Transfer Standard for Digital Hydrographic Data
- established 1992
- intended for wide use





## S57 - shortcomings

- content and carrier (150 8211) combined
- lacks flexibility and ease of extension / development
- difficult to update / introduce new editions
- used almost exclusively for nautical charts
- no longer a contemporary standard
- requires specific tools to use in GIS

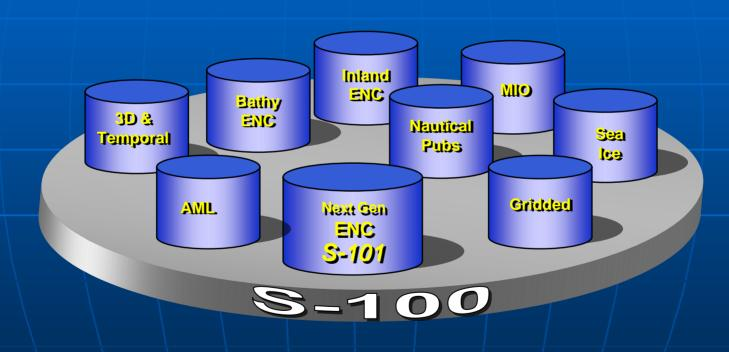




- need to develop and maintain a contemporary standard
- wider user base
- compatible with ISO 19100 series of geographic information standards











- Data content separated from carrier
- S-100 aligned with ISO 19100 series of standards
- Standard never "frozen"
  - valid (latest version)
  - superseded (previous version/s)
  - retired (no longer recommended for use)
- ISO 19100 ... and S-100 data can be used together





 S-100 "family" developed and maintained via an ISO-conforming, web-based IHO Registry





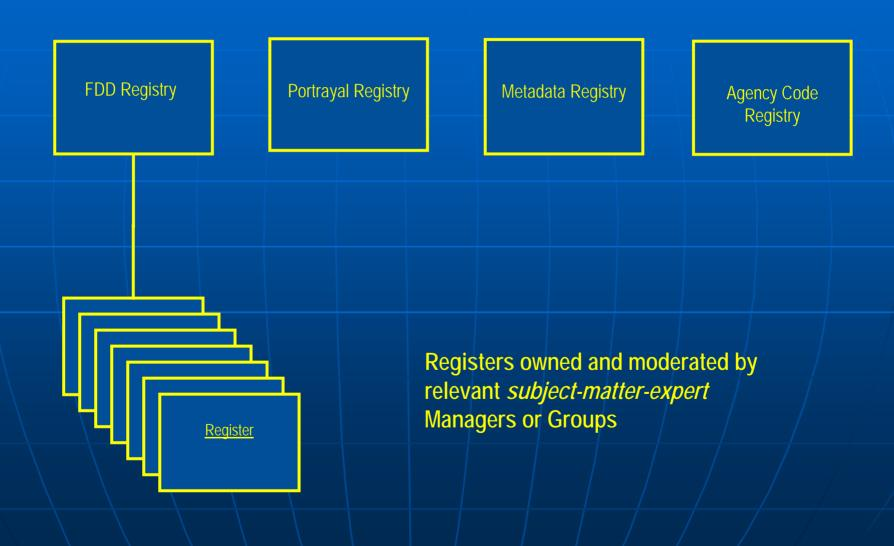
## **IHO Registry**

- Web-based database
  - http://195.217.61.120/iho\_registry/
- Ready to use NOW
- Draft S-100 released 2008; in force ~2010
- Open to IHO and non-IHO users/developers





# **IHO Registry**







### Register Owners

- IHO-owned Registers:
  - Data required to support <u>official</u> hydrographic products and services
  - Examples:
     ENC, Nautical Publications, Survey Bathymetry





### Register Owners

- Non IHO-owned Registers:
  - **Hydro-related Registers -**
  - data that complements marine navigation and supports the activities of national hydrographic authorities but are not required to meet the SOLAS obligations of national hydrographic authorities.

#### **Examples:**

InlandENC, Dynamic Ice Coverage, Marine weather/climate, Additional Military Layers, Vessel traffic information





## Register Owners

#### Other Registers:

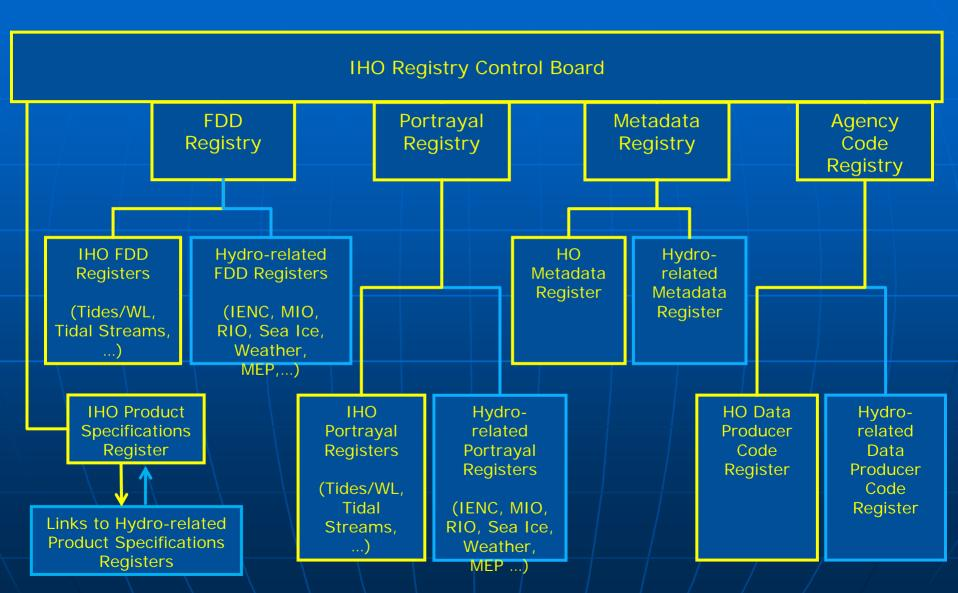
- data with indirect relationships with the primary marine navigation roles of national hydrographic authorities
- Owned, managed and maintained by the appropriate non-IHO competent authorities <u>under their own Registry</u> <u>arrangements</u>; for example, in other ISO 19100 Registries

#### Examples:

Maritime Spatial Data Infrastructures (MSDI), Oil and Gas Industry applications, Coastal Zone/Littoral Management



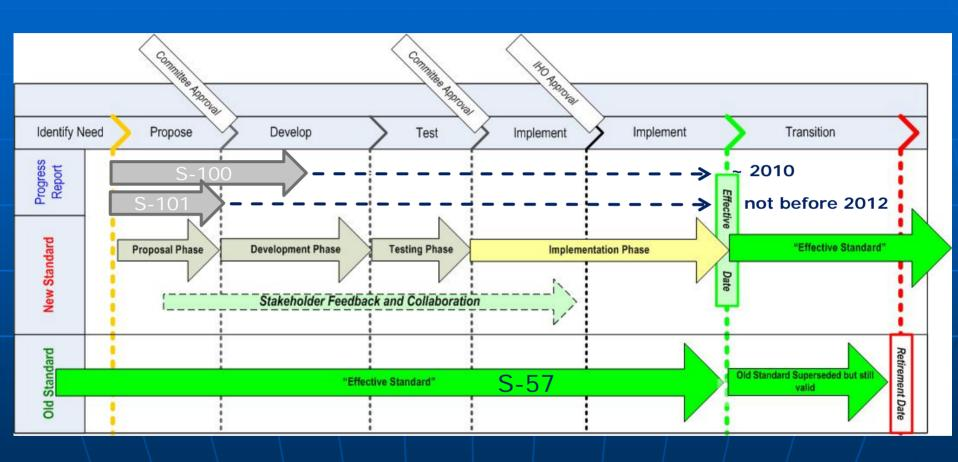








#### **Timetable**







#### More Information

http://www.iho.int/COMMITTEES/CHRIS/TSMAD/tsmadintro.htm#S-100





#### International Hydrographic Organization

International Hydrographic Bureau
4, Quai Antoine 1<sup>er</sup>
B.P. 445
MC 98011 MONACO CEDEX
Principauté de Monaco

Telephone: +377 93 10 81 00

e-mail: robert.ward@ihb.mc

WEB Site: www.iho.int